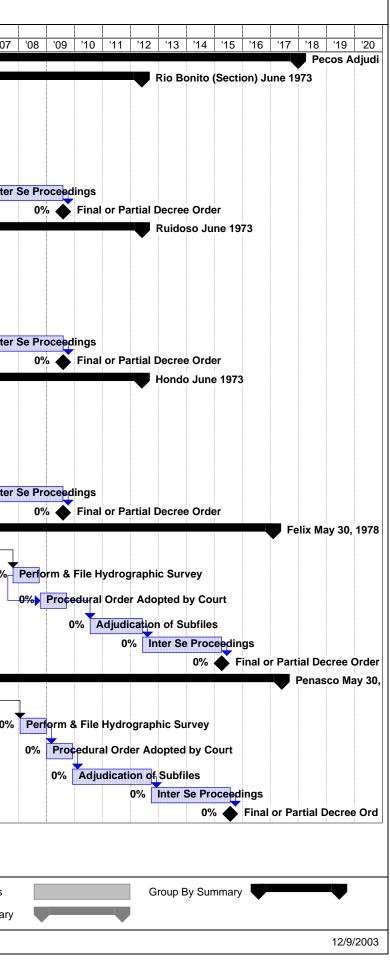
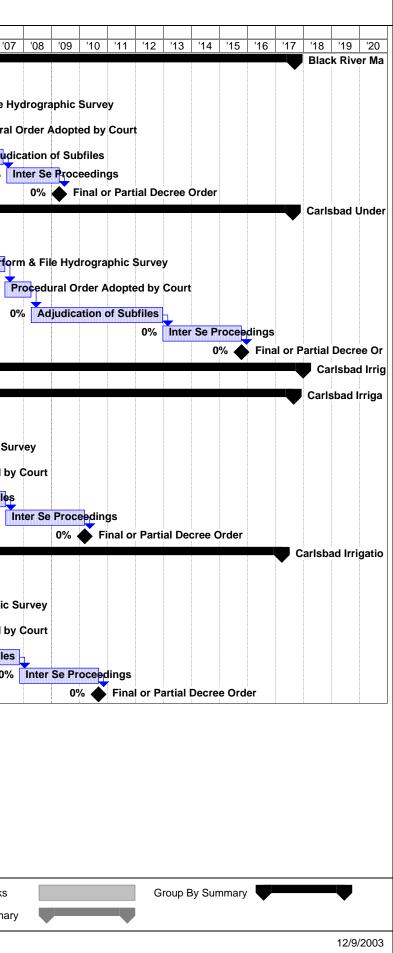
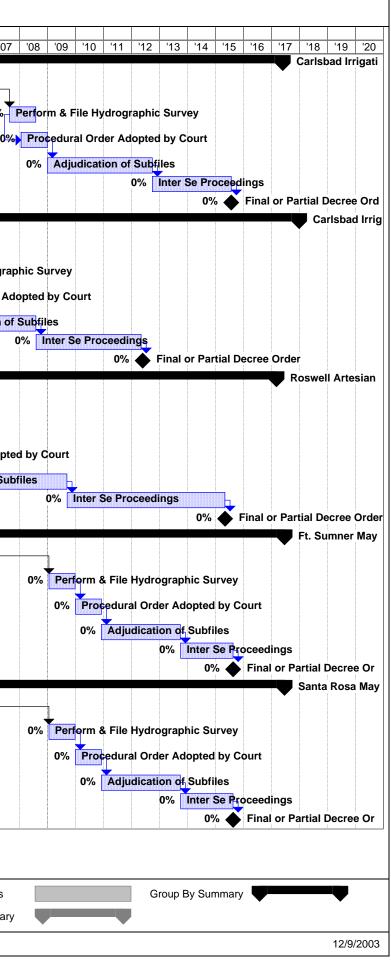
ID	Task Name	Duration	Finish	% Complete	'84 '85 '86 '87 '88 '89 '90 '91 '92 '93 '94 '95 '96 '97 '98 '99 '00 '01 '02 '03 '04 '05	06 '0
1	Pecos Adjudications	440.15 mo	12/31/2017	13%		
2	Rio Bonito (Section) June 1973	368.25 mo	6/1/2012	54%		
3	Adjudication Filed in Federal or State Court	0 mo	1/2/1984	100%	Adjudication Filed in Federal or State Court	
4	Perform & File Hydrographic Survey	12 mo	9/20/1985	100%	0% Perform & File Hydrographic Survey	
5	Procedural Order Adopted by Court	12 mo	9/4/1987	100%	100% Procedural Order Adopted by Court	
6	Adjudication of Subfiles	60 mo	10/8/1992	100%	100% Adjudication of Subfiles	
7	Inter Se Proceedings	36 mo	8/7/2009	0%)% Int
8	Final or Partial Decree Order	36 mo	6/1/2012	0%		
9	Ruidoso June 1973	368.3 mo	6/4/2012	40%		
10	Adjudication Filed in Federal or State Court	0 mo	1/2/1984	100%	Adjudication Filed in Federal or State Court	
11	Perform & File Hydrographic Survey	12 mo	8/26/1985	100%	9 % Perform & File Hydrographic Survey	
12	Procedural Order Adopted by Court	12 mo	5/1/1996	100%	100% Procedural Order Adopted by Court	
13	Adjudication of Subfiles	24 mo	10/12/1998	100%	100% Adjudication of Subfiles	
14	Inter Se Proceedings	36 mo	8/10/2009	0%		% Int
15	Final or Partial Decree Order	36 mo	6/4/2012	0%		
16	Hondo June 1973	368.25 mo	6/1/2012	40%		
17	Adjudication Filed in Federal or State Court	0 mo	1/2/1984	100%	Adjudication Filed in Federal or State Court	
18	Perform & File Hydrographic Survey	12 mo	8/26/1985	100%	% Perform & File Hydrographic Survey	
19	Procedural Order Adopted by Court	12 mo	5/1/1996	100%	100% Procedural Order Adopted by Court	
20	Adjudication of Subfiles	24 mo	10/9/1998	100%	100% Adjudication of Subfiles	
21	Inter Se Proceedings	36 mo	8/7/2009	0%		% Int
22	Final or Partial Decree Order	36 mo	6/1/2012	0%		
23	Felix May 30, 1978	428.5 mo	2/8/2017	0%		
24	Adjudication Filed in Federal or State Court	0 mo	1/2/1984	100%	Adjudication Filed in Federal or State Court	
25	Perform & File Hydrographic Survey	12 mo	10/1/2008	0%		0%
26	Procedural Order Adopted by Court	12 mo	9/22/2009	0%		
27	Adjudication of Subfiles	24 mo	6/8/2012	0%		
	Inter Se Proceedings	36 mo	4/8/2015	0%		
28	_	04 ma	2/8/2017	0%		
28 29	Final or Partial Decree Order	24 mo				
	Final or Partial Decree Order Penasco May 30, 1978	432.5 mo	5/31/2017	0%		ر الجند ال
29	Penasco May 30, 1978 Adjudication Filed in Federal or		5/31/2017 1/2/1984		Adjudication Filed in Federal or State Court	
29 30	Penasco May 30, 1978	432.5 mo		100%	Adjudication Filed in Federal or State Court	0
29 30 31	Penasco May 30, 1978 Adjudication Filed in Federal or State Court	432.5 mo 0 mo	1/2/1984	100%	Adjudication Filed in Federal or State Court	0
29 30 31 32	Penasco May 30, 1978 Adjudication Filed in Federal or State Court Perform & File Hydrographic Survey Procedural Order Adopted by Court	432.5 mo 0 mo 12 mo 12 mo	1/2/1984 12/31/2008 12/9/2009	100% 0% 0%	Adjudication Filed in Federal or State Court	C
29 30 31 32 33	Penasco May 30, 1978 Adjudication Filed in Federal or State Court Perform & File Hydrographic Survey	432.5 mo 0 mo 12 mo	1/2/1984 12/31/2008	100% 0% 0%	Adjudication Filed in Federal or State Court	C

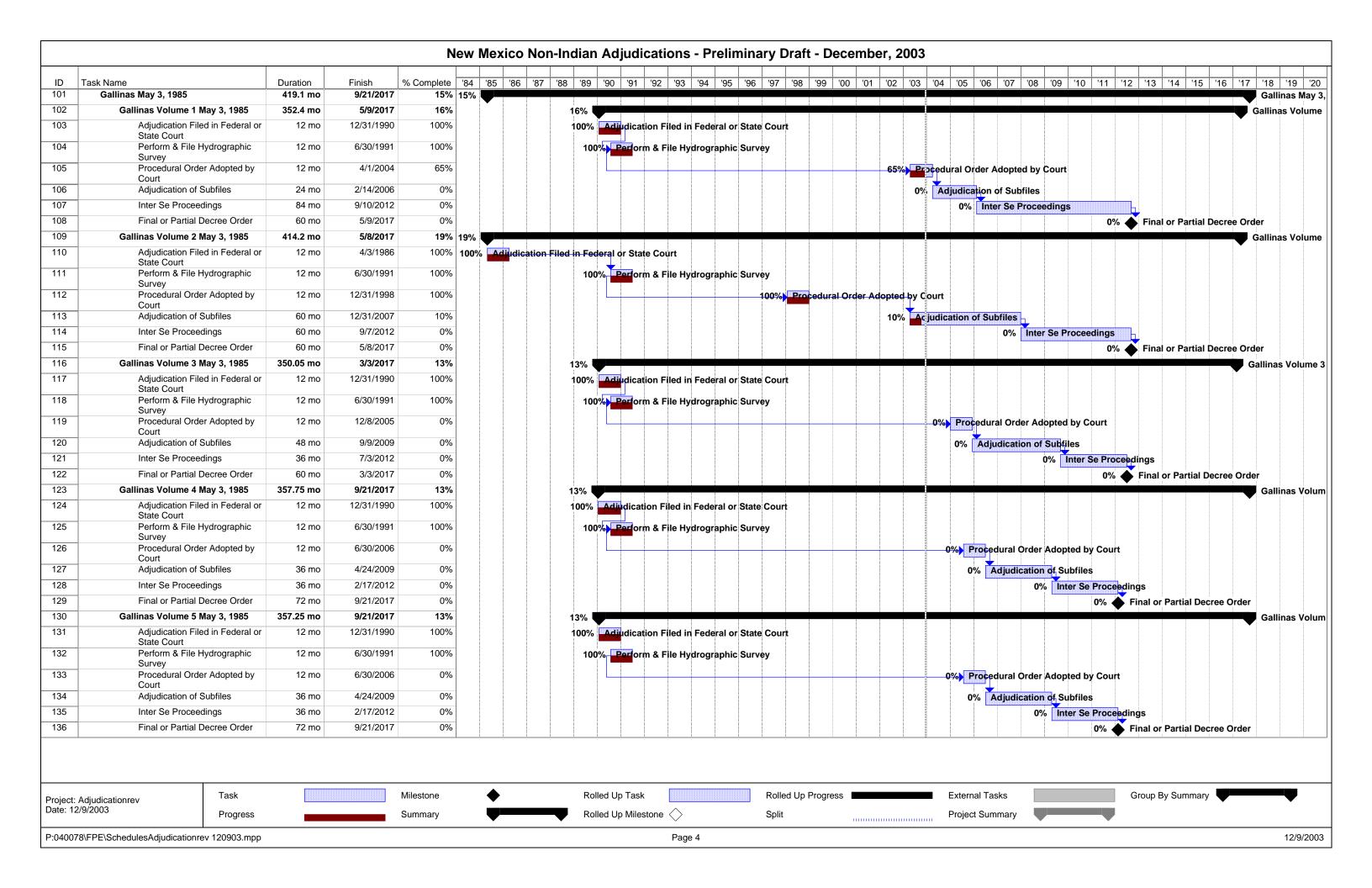


ID	Task Name	Duration	Finish	% Complete	'84 '8	5 '86	'87	'88	89 '90) '91	'92	2 '9	3 '94	95	'96	'97	'98 '	99	'00	'01	'02	'03	'04	'05	'06 '07
37	Black River May 30, 1978	436.2 mo	9/12/2017	0%																F		-		F	
38	Adjudication Filed in Federal or State Court (Finished 5/30/78)	0 mo	1/2/1984	100%	Adjud	ication I	Filed i	n Fede	ral or St	ate Co	ourt (l	Finisl	ned 5/3	0/78)									ור		
39	Perform & File Hydrographic Survey	12 mo	5/30/2005	0%																		0)	6 Pe	rfo rm	& File H
40	Procedural Order Adopted by Court	12 mo	5/4/2006	0%																		rannannann	0%	, Pr	ocedural
41	Adjudication of Subfiles	12 mo	4/13/2007	0%																		mmmm		0%	Adjudi
42	Inter Se Proceedings	24 mo	4/15/2009	0%																		mmmm			0%
43	Final or Partial Decree Order	108 mo	9/12/2017	0%																		mannan			
44	Carlsbad Underground Basin (CUB) May 30, 1978	435.35 mo	8/18/2017	0%																					
45	Adjudication Filed in Federal or State Court (Finished 5/30/78)	0 mo	1/2/1984	100%	Adjud	ication I	Filed i	n Fede	ral or Si	ate Co	ourt (l	Finisl	ned 5/3	0/78)								minim			
46	Perform & File Hydrographic Survey	12 mo	5/6/2007	0%																		annanna ann		0%	Perfor
47	Procedural Order Adopted by Court	12 mo	4/11/2008	0%																		Invanvanva			0% <mark>F</mark>
48	Adjudication of Subfiles	60 mo	12/24/2012	0%																		mmmm			0
49	Inter Se Proceedings	36 mo	10/16/2015	0%																		mannaa			
50	Final or Partial Decree Order	24 mo	8/18/2017	0%																		mannan			
51	Carlsbad Irrigation District (CID) May 30, 1978	440.15 mo	12/31/2017	10%																					
52	Carlsbad Irrigation District (CID) - Section 1 May 30, 1978	435.75 mo	8/30/2017	14%																					
53	Adjudication Filed in Federal or State Court (Finished 5/30/78)	0 mo	1/2/1984	100%	Adjud	ication I	Filed i	n Fede	ral or St	ate Co	ourt (l	Finisl	ned 5/3	0/78)								mmmm			
54	Perform & File Hydrographic Survey	12 mo	8/15/2002	100%															100	%	<mark>erf</mark> orn	n & F	ile Hy	drogr	aphic Su
55	Procedural Order Adopted by Court	12 mo	2/21/2003	100%															1	100%)	Proc	edur	al Oro	ler Ac	lopted by
56	Adjudication of Subfiles	48 mo	5/16/2007	10%																	10%	Adju	Idicat	ion of	Subfiles
57	Inter Se Proceedings	36 mo	3/12/2010	0%																		mmmm			0% 🚺
58	Final or Partial Decree Order	96 mo	8/30/2017	0%																		annana			
59	Carlsbad Irrigation District (CID) - Section 2 May 30, 1978	430.15 mo	3/27/2017	16%																					
60	Adjudication Filed in Federal or State Court (Finished 5/30/78)	0 mo	1/2/1984		Adjud	ication I	Filed i	n Fede	ral or St	ate Co	ourt (l	Finisl	ned 5/3	0/78)							-	mannann			
61	Perform & File Hydrographic Survey	12 mo	1/10/2003	100%																					graphic S
62	Procedural Order Adopted by Court	12 mo	2/21/2003	100%															1	100%	Proc	edur	al Oro	ler Ac	lopted by
63	Adjudication of Subfiles	60 mo	11/14/2007	15%																	15%	Adju	Idicat	ion of	Subfiles
64	Inter Se Proceedings	36 mo	9/9/2010	0%																		rannann			0%
65	Final or Partial Decree Order	84 mo	3/27/2017	0%																					

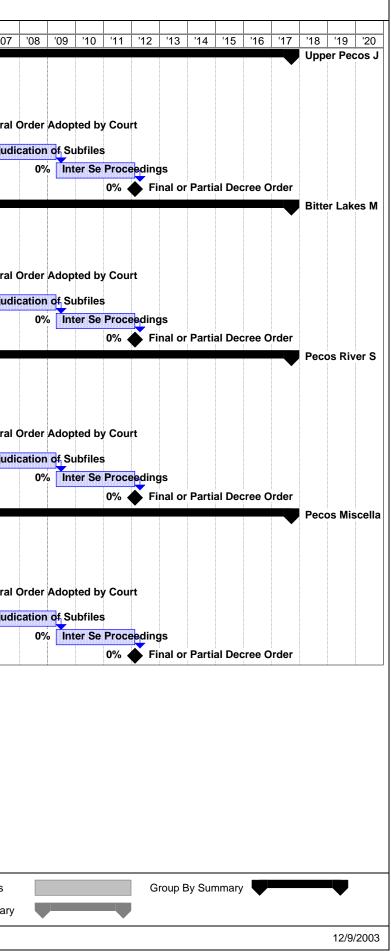


ID	Task Name	Duration	Finish	% Complete	'84	'85	'86 '8	7 '88	'89	'90	'91	'92	'93	'94 '9	95 '9	6 '97	7 9	8 '99) '00	'01	'02	'03	'04	'05	'06 '0
66	Carlsbad Irrigation District (CID) - Section 3 May 30, 1978	432.5 mo	5/31/2017	0%																					
67	Adjudication Filed in Federal or State Court (Finished 5/30/78)	0 mo	1/2/1984	100%	-Ac	djudica	tion File	d in Fe	deral	or State	Cour	t (Fini	ished	5/30/78)										
68	Perform & File Hydrographic Survey	12 mo	8/4/2008	0%	•																				0%
69	Procedural Order Adopted by Court	12 mo	12/31/2008	0%	•																				0
70	Adjudication of Subfiles	48 mo	10/2/2012	0%	-																				
71	Inter Se Proceedings	36 mo	7/29/2015	0%	-																				
72	Final or Partial Decree Order	24 mo	5/31/2017	0%	-																				
73	Carlsbad Irrigation District (CID) - Section 4 May 30, 1978	440.15 mo	12/31/2017	6%																					
74	Adjudication Filed in Federal or State Court (Finished 5/30/78)	0 mo	1/2/1984	100%	- Ac	djudica	tion File	d in Fe	deral	or State	Cour	t (Fini	ished	5/30/78	\$)										
75	Perform & File Hydrographic Survey	12 mo	2/2/2004	90%	•																90%	Pe	f <mark>or</mark> m (& File	Hydrogr
76	Procedural Order Adopted by Court	12 mo	11/4/2004	0%	•																	0%	Proc	edura	al Order A
77	Adjudication of Subfiles	48 mo	8/5/2008	0%	-																		0%	Adjud	dication
78	Inter Se Proceedings	48 mo	5/9/2012	0%	-																				
79	Final or Partial Decree Order	72 mo	12/31/2017	0%	-																				
80	Roswell Artesian Basin (RAB) April 9, 1956	429.6 mo	3/10/2017	6%																					
81	Adjudication Filed in Federal or State Court (Finished 4/9/56)	0 mo	1/2/1984	100%	A	djudica	ation File	d in Fe	deral	or State	Cour	t (Fini	ished	4/9/56)											
82	Perform & File Hydrographic Survey (Finished 12/31/60)	0 mo	1/2/1984	100%	Pe	erform	& File H	ydrogra	aphic \$	Survey ((Finisl	hed 1	2/31/6	D)											
83	Procedural Order Adopted by Court	12 mo	1/30/2004	85%	·																85%	Pro	cedur	al Oro	der Adop
84	Adjudication of Subfiles	72 mo	9/14/2009	0%	-																	0%	Adj	udicat	tion of Su
85	Inter Se Proceedings	72 mo	5/8/2015	0%	-																				
86	Final or Partial Decree Order	24 mo	3/10/2017	0%	-																				
87	Ft. Sumner May 30, 1978	433.35 mo	6/23/2017	0%																					
88	Adjudication Filed in Federal or State Court (Finished 5/30/78)	0 mo	1/2/1984	100%	-Ac	djudica	tion File	d in Fe	deral	or State	Cour	t (Fini	ished	5/30/78	»——										
89	Perform & File Hydrographic Survey	12 mo	12/31/2009	0%	•																				
90	Procedural Order Adopted by Court	12 mo	12/8/2010	0%	•																				
91	Adjudication of Subfiles	36 mo	10/2/2013	0%	'																				
92	Inter Se Proceedings	24 mo	8/21/2015	0%																					
93	Final or Partial Decree Order	24 mo	6/23/2017	0%																					
94	Santa Rosa May 30, 1978	433.35 mo	6/23/2017	0%																					
95	Adjudication Filed in Federal or	0 mo	1/2/1984	100%	- Ac	djudica	tion File	d in Fe	deral	or State	Cour	t (Fini	ished	5/30/78	s)										
96	State Court (Finished 5/30/78) Perform & File Hydrographic Survey	12 mo	12/31/2009	0%	-																				
97	Procedural Order Adopted by Court	12 mo	12/8/2010	0%	•																				
98	Adjudication of Subfiles	36 mo	10/2/2013	0%	-																				
99	Inter Se Proceedings	24 mo	8/21/2015	0%	,																				
100	Final or Partial Decree Order	24 mo	6/23/2017	0%	•																				
roioat	Adjudicationrov			Milestone					Ro	olled Up	Task					Ro	olled L	Jp Prog	ress I					Extern	nal Tasks
	Adjudicationrev Task 2/9/2003 Progress			Summary		Ţ				olled Up I		one <	\Diamond			Sp								Projec	t Summa
	`					•		•		•			~											•	





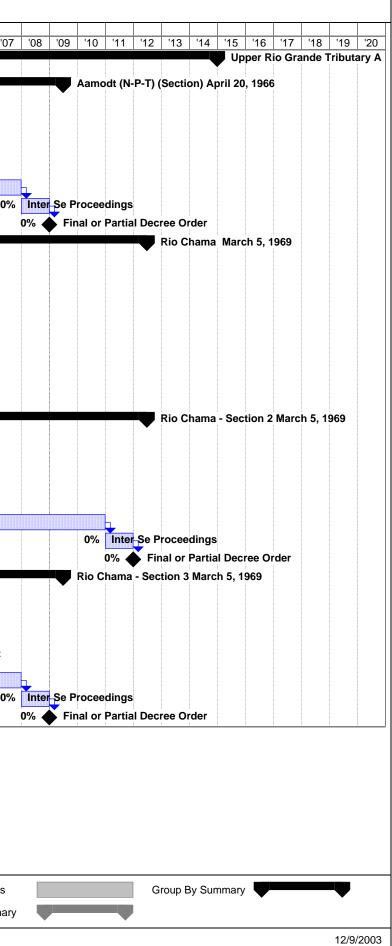
137	Fask Name	Duration	Finish	% Complete	'84 '85 '86 '87 '88 '89 '90 '91 '92 '93 '94 '95 '96 '97 '98 '99 '00 '01 '02 '03 '04	05 '06 '07
	Upper Pecos January 15, 1985	434.95 mo	9/21/2017	13%		-
138	Adjudication Filed in Federal or State Court	12 mo	1/15/1985	100%	Adjudication Filed in Federal or State Court	
139	Perform & File Hydrographic Survey	12 mo	6/30/1991	100%	100% Perform & File Hydrographic Survey	
140	Procedural Order Adopted by Court	12 mo	6/30/2006	0%		9%) Procedural
141	Adjudication of Subfiles	36 mo	4/24/2009	0%		0% Adjud
142	Inter Se Proceedings	36 mo	2/17/2012	0%		
143	Final or Partial Decree Order	72 mo	9/21/2017	0%		
144	Bitter Lakes May 30, 1978	436.55 mo	9/21/2017	7%		
145	Adjudication Filed in Federal or State Court (Finished 5/30/78)	0 mo	1/2/1984	100%	Adjudication Filed in Federal or State Court (Finished 5/30/78)	
146	Perform & File Hydrographic Survey	12 mo	6/30/1991	100%	100% Perform & File Hydrographic Survey	
147	Procedural Order Adopted by Court	12 mo	6/30/2006	0%		0% Procedural
148	Adjudication of Subfiles	36 mo	4/24/2009	0%		0% Adjud
149	Inter Se Proceedings	36 mo	2/17/2012	0%		
150	Final or Partial Decree Order	72 mo	9/21/2017	0%		
151	Pecos River Supplemental May 30, 1978	436.55 mo	9/21/2017	7%		
152	Adjudication Filed in Federal or State Court (Finished 5/30/78)	0 mo	1/2/1984	100%	Adjudication Filed in Federal or State Court (Finished 5/30/78)	
153	Perform & File Hydrographic Survey	12 mo	6/30/1991	100%	100% Perform & File Hydrographic Survey	
154	Procedural Order Adopted by Court	12 mo	6/30/2006	0%		0%) Procedural
155	Adjudication of Subfiles	36 mo	4/24/2009	0%		0% Adjud
156	Inter Se Proceedings	36 mo	2/17/2012	0%		
157	Final or Partial Decree Order	72 mo	9/21/2017	0%		
158	Pecos Miscellaneous May 30, 1978	436.55 mo	9/21/2017	7%		
159	Adjudication Filed in Federal or State Court (Finished 5/30/78)	0 mo	1/2/1984	100%	Adjudication Filed in Federal or State Court (Finished 5/30/78)	
160	Perform & File Hydrographic Survey	12 mo	6/30/1991	100%	100% Perform & File Hydrographic Survey	
161	Procedural Order Adopted by Court	12 mo	6/30/2006	0%		0% Procedural
162	Adjudication of Subfiles	36 mo	4/24/2009	0%		0% Adjud
163	Inter Se Proceedings	36 mo	2/17/2012	0%		
164	Final or Partial Decree Order	72 mo	9/21/2017	0%		



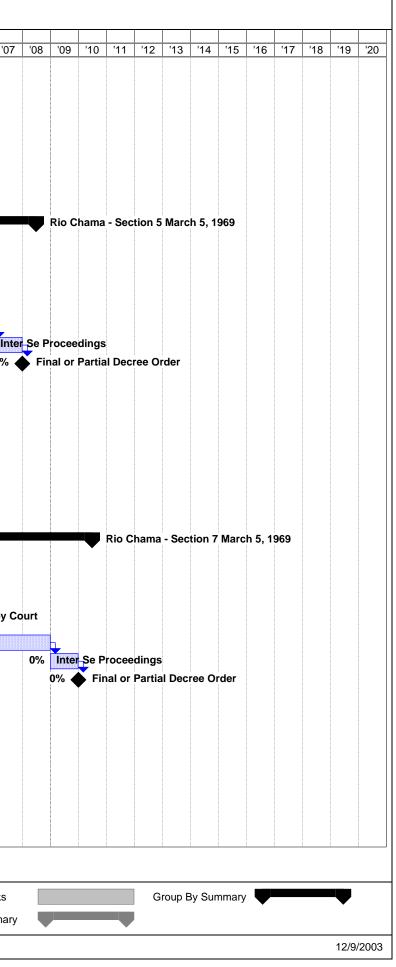
ID	Task Name	Duration	Finish	% Complete	'84 '85 '86 '87 '88 '89 '90 '91 '92 '93 '94 '95 '96 '97 '98 '99 '00 '01 '02 '03 '04 '05 '06	06 '07
165	Upper Rio Grande Tributary Adjudications	400 mo	12/31/2014	78%		
166	Aamodt (N-P-T) (Section) April 20, 1966	329.8 mo	6/30/2009	76%		
167	Adjudication Filed in Federal or State Court	0 mo	1/31/1984	100%	Adjudication Filed in Federal or State Court	
168	Perform & File Hydrographic Survey	11.95 mo	12/31/1984	100%	Perform & File Hydrographic Survey	
169	Procedural Order Adopted by Court	1.1 mo	1/31/1985	100%	00% Procedural Order Adopted by Court	
170	Adjudication of Subfiles	297.25 mo	12/31/2007	80%	80% Adjudication of Subfiles	
171	Inter Se Proceedings	12.8 mo	12/31/2008	0%		0%
172	Final or Partial Decree Order	6.35 mo	6/30/2009	0%		
173	Rio Chama March 5, 1969	368.1 mo	6/27/2012	82%		
174	Rio Chama - Section 1 March 5, 1969	27.25 mo	3/3/1986	100%	Rio Chama - Section 1 March 5, 1969	
175	Adjudication Filed in Federal or State Court	0 mo	1/31/1984	100%	Adjudication Filed in Federal or State Court	
176	Perform & File Hydrographic Survey	11.95 mo	12/31/1984	100%	Perform & File Hydrographic Survey	
177	Procedural Order Adopted by Court	1.1 mo	1/31/1985	100%	00% Procedural Order Adopted by Court	
178	Adjudication of Subfiles	11.9 mo	12/31/1985	100%	00% Adjudication of Subfiles	
179	Inter Se Proceedings	2.15 mo	2/28/1986	100%	100% Unter Se Proceedings	
180	Final or Partial Decree Order	1 day	3/3/1986	100%	100% 🍑 Final or Partial Decree Order	
181	Rio Chama - Section 2 March 5, 1969	368.1 mo	6/27/2012	81%		
182	Adjudication Filed in Federal or State Court	0 mo	1/31/1984	100%	Adjudication Filed in Federal or State Court	
183	Perform & File Hydrographic Survey	11.91 mo	12/31/1984	100%	Perform & File Hydrographic Survey	
184	Procedural Order Adopted by Court	1.1 mo	1/31/1985	100%	00% Procedural Order Adopted by Court	
185	Adjudication of Subfiles	335.65 mo	12/31/2010	85%	85% Adjudication of Subfiles	
186	Inter Se Proceedings	12.75 mo	12/30/2011	0%		
187	Final or Partial Decree Order	6.35 mo	6/27/2012	0%		
188	Rio Chama - Section 3 March 5, 1969	329.8 mo	6/30/2009	75%		
189	Adjudication Filed in Federal or State Court	0 mo	1/31/1984	100%	Adjudication Filed in Federal or State Court	
190	Perform & File Hydrographic Survey	69.5 mo	8/11/2000	100%	100% Perform & Eile Hydrographic Survey	
191	Procedural Order Adopted by Court	3.95 mo	11/30/2000	100%	100% Procedural Order Adopted by C	Court
192	Adjudication of Subfiles	90.8 mo	12/31/2007	70%	70% Adjudication of Subfiles	
193	Inter Se Proceedings	12.8 mo	12/31/2008	0%		0%
194	Final or Partial Decree Order	6.35 mo	6/30/2009	0%		

P:040078\FPE\SchedulesAdjudicationrev 120903.mpp

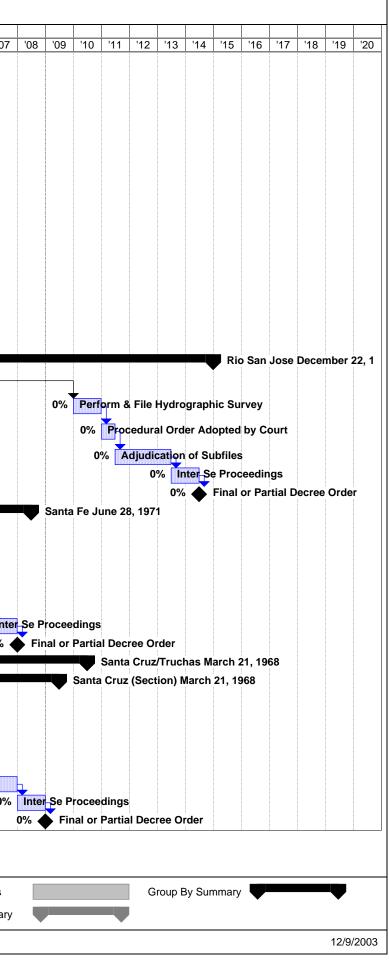
Page 6



ID	Task Name	Duration	Finish	% Complete	84 '85 '86 '87 '88 '89 '90 '91 '92 '93 '94 '95 '96 '97 '98 '99 '00 '01 '02 '03	'04 '05 '06 '07
195	Rio Chama - Section 4 March 5, 1969	27.25 mo	3/3/1986	100%	Rio Chama - Section 4 March 5, 1969	
196	Adjudication Filed in Federal or State Court	0 mo	1/31/1984	100%	Adjudication Filed in Federal or State Court	
197	Perform & File Hydrographic Survey	11.92 mo	12/31/1984	100%	Perform & File Hydrographic Survey	
198	Procedural Order Adopted by Court	1.1 mo	1/31/1985	100%	0% Procedural Order Adopted by Court	
199	Adjudication of Subfiles	11.9 mo	12/31/1985	100%	10% Adjudication of Subfiles	
200	Inter Se Proceedings	2.1 mo	2/28/1986	100%	100% Inter Se Proceedings	
201	Final or Partial Decree Order	1 day	3/3/1986	100%	100% Final or Partial Decree Order	
202	Rio Chama - Section 5 March 5, 1969	317.05 mo	6/30/2008	91%		
203	Adjudication Filed in Federal or State Court	0 mo	1/31/1984	100%	Adjudication Filed in Federal or State Court	
204	Perform & File Hydrographic Survey	208.2 mo	1/14/2000	100%	Perform & File Hydrographic Survey	
205	Procedural Order Adopted by Court	3.2 mo	4/28/2000	100%	100% Procedural Order Ado	pted by Court
206	Adjudication of Subfiles	84.55 mo	12/28/2006	90%	90% Adjudication of Sub	files
207	Inter Se Proceedings	12.75 mo	12/31/2007	0%		0% Inte
208	Final or Partial Decree Order	6.4 mo	6/30/2008	0%		0%
209	Rio Chama - Section 6 March 5, 1969	27.25 mo	3/3/1986	100%	Rio Chama - Section 6 March 5, 1969	
210	Adjudication Filed in Federal or State Court	0 mo	1/31/1984	100%	Adjudication Filed in Federal or State Court	
211	Perform & File Hydrographic Survey	11.95 mo	12/31/1984	100%	Perform & File Hydrographic Survey	
212	Procedural Order Adopted by Court	1.1 mo	1/31/1985	100%	0% Procedural Order Adopted by Court	
213	Adjudication of Subfiles	11.9 mo	12/31/1985	100%	10% Adjudication of Subfiles	
214	Inter Se Proceedings	2.1 mo	2/28/1986	100%	100% Inter Se Proceedings	
215	Final or Partial Decree Order	1 day	3/3/1986	100%	100% 🍑 Final or Partial Decree Order	
216	Rio Chama - Section 7 March 5, 1969	342.55 mo	6/30/2010	62%		
217	Adjudication Filed in Federal or State Court	0 mo	1/31/1984	100%	Adjudication Filed in Federal or State Court	
218	Perform & File Hydrographic Survey	70.4 mo	9/30/2003	100%	100% Perform & File Hydrographic Su	ırvey
219	Procedural Order Adopted by Court	12.85 mo	11/19/2002			
220	Adjudication of Subfiles	86.25 mo	12/31/2008	40%	40% Adjudic ti	ion of Subfiles
221	Inter Se Proceedings	12.75 mo	12/31/2009	0%		
222	Final or Partial Decree Order	6.35 mo	6/30/2010	0%		
223	Rio Chama - Section 8 March 5, 1969	27.25 mo	3/3/1986	100%	Rio Chama - Section 8 March 5, 1969	
224	Adjudication Filed in Federal or State Court	0 mo	1/31/1984	100%	Adjudication Filed in Federal or State Court	
225	Perform & File Hydrographic Survey	11.9 mo	12/28/1984	100%	Perform & File Hydrographic Survey	
226	Procedural Order Adopted by Court	1.05 mo	1/30/1985	100%	0% Procedural Order Adopted by Court	
227	Adjudication of Subfiles	11.9 mo	12/31/1985	100%	00% Adjudication of Subfiles	
228	Inter Se Proceedings	2.1 mo	2/28/1986	100%	100% Inter Se Proceedings	
229	Final or Partial Decree Order	1 day	3/3/1986	100%	100% 🍑 Final or Partial Decree Order	
	Adjudicationrev			Milestone	Rolled Up Task Rolled Up Progress	External Tasks
	2/9/2003 Progress			Summary	Rolled Up Milestone 🚫 Split	Project Summary



ID	Task Name	Duration	Finish	% Complete	84 '85 '86 '87 '88 '89 '90 '91 '92 '93 '94 '95 '96 '97 '98 '99 '00 '01 '02 '03 '04	l '05 '06 '0
230	Jemez June 7, 1983	220.75 mo	12/29/2000	100%	Jemez June 7, 198	
231	Adjudication Filed in Federal or	0 mo	1/31/1984	100%	⊢Adjudication Filed in Federal or State Court	
232	State Court Perform & File Hydrographic Survey	11.95 mo	12/31/1984	100%	Perform & File Hydrographic Survey	
233	Procedural Order Adopted by Court	1.05 mo	1/30/1985		0% Procedural Order Adopted by Court	
234	Adjudication of Subfiles	188 mo	6/30/1999	100%	10% Adjudication of Subfiles	
235 236	Inter Se Proceedings Final or Partial Decree Order	13.1 mo 6.5 mo	6/30/2000 12/29/2000	100%	100% Inter Se Proceedings	0
230	Red River November 2, 1972	220.75 mo	12/29/2000	100%	100% International Contraction	
237	Adjudication Filed in Federal or	0 mo	1/31/1984		Adjudication Filed in Federal as State Court	ber 2, 1972
	State Court				Adjudication Filed in Federal or State Court	
239	Perform & File Hydrographic Survey	11.95 mo	12/31/1984	100%	Perform & File Hydrographic Survey	
240	Procedural Order Adopted by Court	1.05 mo	1/30/1985	100%	0% Procedural Order Adopted by Court	
241	Adjudication of Subfiles	188 mo	6/30/1999	100%	0% Adjudication of Subfiles	
242	Inter Se Proceedings	13.1 mo	6/30/2000	100%	100% Inter Se Proceedings	
243	Final or Partial Decree Order	6.5 mo	12/29/2000	100%	100% 🍝 Final or Partial Decre	e Order
244	Rio San Jose December 22, 1982	400 mo	12/31/2014	0%		
245	Adjudication Filed in Federal or State Court	0 mo	1/31/1984	100%	Adjudication Filed in Federal or State Court	
246	Perform & File Hydrographic Survey	12.8 mo	12/31/2010	0%		
247	Procedural Order Adopted by Court	6.4 mo	6/30/2011	0%		
248	Adjudication of Subfiles	25.45 mo	6/28/2013	0%		
249	Inter Se Proceedings	12.75 mo	6/30/2014	0%		
250	Final or Partial Decree Order	6.4 mo	12/31/2014	0%		
251	Santa Fe June 28, 1971	317.05 mo	6/30/2008	85%		
252	Adjudication Filed in Federal or	0 mo	1/31/1984	100%	⊢Adjudication Filed in Federal or State Court	
253	State Court Perform & File Hydrographic Survey	11.95 mo	12/31/1984	100%	Perform & File Hydrographic Survey	
254	Procedural Order Adopted by Court	1.05 mo	1/30/1985		0% Procedural Order Adopted by Court	
055		004.45 mm	40/00/0000			
255	Adjudication of Subfiles	284.45 mo	12/29/2006		00% Adjudication of Subfiles	
256	Inter Se Proceedings Final or Partial Decree Order	12.75 mo	12/31/2007	0%		0% Ir
257 258	Santa Cruz/Truchas March 21, 1968	6.4 mo 342.55 mo	6/30/2008 6/30/2010	0% 79%		0%
259	Santa Cruz (Section) March 21,	329.8 mo	6/30/2009	79%		
260	1968 Adjudication Filed in Federal or	0 mo	1/31/1984	100%	⊢Adjudication Filed in Federal or State Court	
261	State Court Perform & File Hydrographic	11.95 mo	12/31/1984		Perform & File Hydrographic Survey	
	Survey					
262	Procedural Order Adopted by Court	1.1 mo	1/31/1985	100%	0% Procedural Order Adopted by Court	
263	Adjudication of Subfiles	297.25 mo	12/31/2007		2% Adjudication of Subfiles	
264	Inter Se Proceedings	12.8 mo	12/31/2008	0%		0
265	Final or Partial Decree Order	6.35 mo	6/30/2009	0%		
Project	Adjudicationrev Task			Milestone	Rolled Up Task Rolled Up Progress	External Tasks
	2/9/2003 Progress			Summary	Bolled Up Milestone	Project Summa
	-			-		



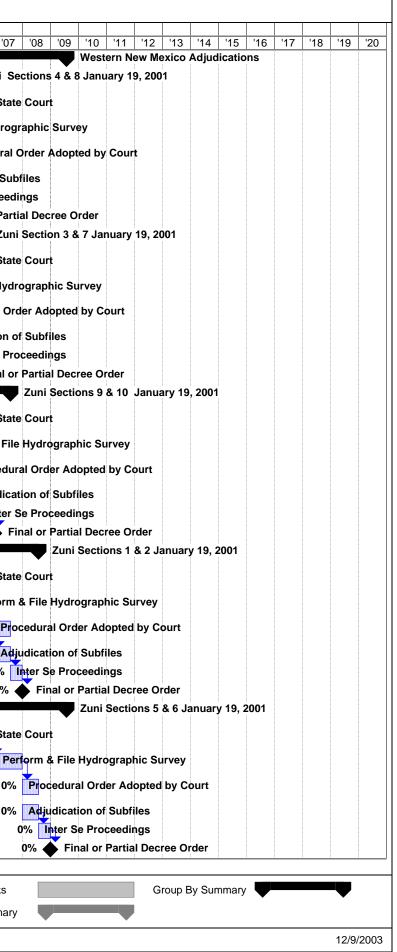
					lew Me																	, z					
ID	Task Name	Duration	Finish	% Complete	'84 '8	5 '	86 '8	37 '8	8 '89) '90	'91	'92	'93	'94	'95	'96	'97	'98	'99	'00	'01	'02	'03	'04	'05	'06	'07
266	Truchas (Section) March 21, 1968	342.55 mo	6/30/2010	81%																							
267	Adjudication Filed in Federal or State Court	0 mo	1/31/1984	100%	Adjuc	dicat	ion File	ed in F	edera	l or St	ate C	ourt															
268	Perform & File Hydrographic Survey	11.95 mo	12/31/1984	100%	Perform	n & I	File Hy	drogra	aphic	Survey	'																
269	Procedural Order Adopted by Court	1.05 mo	1/30/1985	100%	00% Pi	roce	dural C	Order /	Adopte	ed by (Court																
270	Adjudication of Subfiles	310.05 mo	12/31/2008	85%	85% 🔺	djud	lication	n of Su	ubfiles	i.						:			:								
271	Inter Se Proceedings	12.75 mo	12/31/2009	0%																							
272	Final or Partial Decree Order	6.35 mo	6/30/2010	0%																							
273	Taos February 4, 1969	304.25 mo	6/29/2007	89%																							
274	Adjudication Filed in Federal or State Court	0 mo	1/31/1984	100%	Adjuc	dicat	ion File	ed in F	edera	l or St	ate C	ourt															•
275	Perform & File Hydrographic Survey	11.95 mo	12/31/1984	100%	Perform	n & I	File Hy	drogra	aphic	Survey	'																
276	Procedural Order Adopted by Court	1.1 mo	1/31/1985	100%	00% Pi	roce	dural O	Order /	Adopte	ed by C	Court																
277	Adjudication of Subfiles	271.8 mo	12/30/2005	95%	95% 🍒	djud	ication	n of Su	ubfiles										l			l				h	
278	Inter Se Proceedings	12.7 mo	12/29/2006	0%																					0%	Inter	Se
279	Final or Partial Decree Order	6.4 mo	6/29/2007	0%																						0%	F

Project: Adjudicationrev	Task	Milestone	•	Rolled Up Task		Rolled Up Progress	External Tasks
Date: 12/9/2003	Progress	 Summary		Rolled Up Milestone	\sim	Split	 Project Summa
P:040078\FPE\SchedulesAdjudicationre	ev 120903.mpp				Page 9		

0% 0%	0%	'10		'12 aas (Se	'13 ection	'14 •) Maro	'15 ch 21,	'16 1968	'17	'18	'19	'20
	0%	Se P										
	0%	Se P										
	0%	Se P										
	0%	Se P)roc									
	0%	Se P)rac									
	0%	Se P										
	0%	Se P	Iraca-	1								
		1 🕶	1									
Taos	Fohru			Partia	I Decr	ee Or	der					
	i ebiu	ary 4	, 1969									
rocee	dings											
		1										
nal or	Partia											
al or	Partia											
			ree Or	rder								

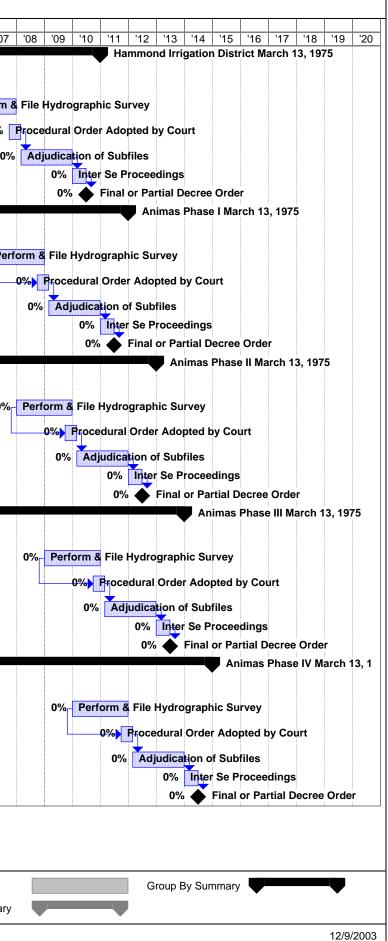


ID	Task Name	Duration	Finish	% Complete	'84	'85	'86	'87	'88	'89	'90	'91	'92	'93	'94	'95	'96	'97	'98	'99	'00	'01	'02	'03	'04	'05	'06
280	Western New Mexico Adjudications	109.5 mo	7/31/2009	2%																	2%	Ť					
281	Zuni Sections 4 & 8 January 19, 2001	63.2 mo	12/19/2005	10%																	10%	ý-					🛛 Zuni
282	Adjudication Filed in Federal or State Court	1 day	1/19/2001	100%																	100%	Adj	judica	tion F	- led in	Federa	al or १
283	Perform & File Hydrographic Survey	6.25 mo	1/30/2004	50%																			51	0%	Ferfor	m & Fil	e Hyd
284	Procedural Order Adopted by Court	6.45 mo	12/19/2005	0%																					0 '	% <mark>)</mark> Pro	cedu
285	Adjudication of Subfiles	6.45 mo	7/30/2004	0%																				0%	, <mark>Adj</mark> i	udicatio	on of
286	Inter Se Proceedings	6.35 mo	1/31/2005	0%																					0% 🚺	nter Se	Proc
287	Final or Partial Decree Order	6.35 mo	7/29/2005	0%																					0%	🛉 Fina	al or F
288	Zuni Section 3 & 7 January 19, 2001	71.05 mo	7/31/2006	0%																	0 %	-					V Z
289	Adjudication Filed in Federal or State Court	1 day	1/19/2001	100%																	100%	Adj	judica	tion F	[:] led in	Federa	al or S
290	Perform & File Hydrographic Survey	11.8 mo	12/31/2004	0%																				0%	, Perf	orm &	File H
291	Procedural Order Adopted by Court	7.4 mo	7/28/2005	0%																					-0%	Proce	dural
292	Adjudication of Subfiles	7.45 mo	7/29/2005	0%																					0%	Adjuc	licatic
293	Inter Se Proceedings	5.35 mo	12/30/2005	0%																					C)% <mark>İn</mark>	ter Se
294	Final or Partial Decree Order	7.45 mo	7/31/2006	0%																					ranna .	0% 🔶	Fina
295	Zuni Sections 9 & 10 January 19, 2001	83.85 mo	7/31/2007	0%																	0%	-			A		
296	Adjudication Filed in Federal or State Court	1 day	1/19/2001	100%																	100%	Adj	judica	tion F	iled in	Federa	al or S
297	Perform & File Hydrographic Survey	11.75 mo	12/30/2005	0%																					0%	Perfo	۶rm &
298	Procedural Order Adopted by Court	7.5 mo	7/31/2006	0%																					WINNING THE REAL PROPERTY OF T	0%	Proce
299	Adjudication of Subfiles	7.5 mo	7/31/2006	0%																					mannan	0%	Adjuc
300	Inter Se Proceedings	5.25 mo	12/29/2006	0%																					mmmm	0%	% <mark>İ</mark> nt
301	Final or Partial Decree Order	7.45 mo	7/31/2007	0%																					mmmm	0	% 🄶
302	Zuni Sections 1 & 2 January 19, 2001	96.7 mo	7/31/2008	0%																	0%						
303	Adjudication Filed in Federal or State Court	1 day	1/19/2001	100%																	100%	Adj	judica	tion F	iled in	Federa	al or S
304	Perform & File Hydrographic Survey	11.65 mo	12/29/2006	0%																					annannan	0%	Perfo
305	Procedural Order Adopted by Court	7.45 mo	7/31/2007	0%																							0%
306	Adjudication of Subfiles	7.45 mo	7/31/2007	0%																					mmmm		0%
307	Inter Se Proceedings	5.3 mo	12/31/2007	0%																					numun		0%
308	Final or Partial Decree Order	7.5 mo	7/31/2008	0%																					mannan		0
309	Zuni Sections 5 & 6 January 19, 2001	109.5 mo	7/31/2009	0%																	0%						
310	Adjudication Filed in Federal or State Court	1 day	1/19/2001	100%																	100%	n <mark>Ad</mark> j	judica	tion F	led in	Federa	al or S
311	Perform & File Hydrographic Survey	11.7 mo	12/31/2007	0%																					manna		0%
312	Procedural Order Adopted by Court	7.5 mo	7/31/2008	0%																					mannan		
313	Adjudication of Subfiles	7.55 mo	7/31/2008	0%																					ATTENTION OF A DECEMBER OF A D		
314	Inter Se Proceedings	5.3 mo	12/31/2008	0%																					mmmm		
315	Final or Partial Decree Order	7.5 mo	7/31/2009	0%																							
	Task			Milestone						Po	lled Up	Tool	,					Pollo	d Up	Droge	2000					Externa	
	Adjudicationrev Task 2/9/2003 Progress			Summary							lled Up			\bigtriangleup				Split		riugi	692					Externa Project	



	Task Name San Juan River Basin Adjudications	Duration 427.1 mo	Finish 12/30/2016	% Complete 31%	'84 '85	'86	'87 '88	'89	'90 '91	'92	'93 '	'94 '9	95 '96	'97	'98	'99 '(00 00)1	'02 '0	3 '0)4	'05 '(06 07	' '08	'09	'10 '1	1 '12	13	'14	'15	'16	'17 '1 San J		
17	La Plata Phase I March 13, 1975	276.4 mo	3/30/2005	69%																		laF	Plata Ph	ase I M	larch 1	3, 1975					_	Janj		ve
18	Adjudication Filed in Federal or	1.05 mo	1/30/1984		Adjudicat	tion Fil	ed in Feder	al or S	State Cou	rt										mmm			1414 1 1			5, 1575								
10	State Court																																	
19	Perform & File Hydrographic Survey	16.8 mo	3/1/2004	75%														75	% Pe	rf c r m	8 Fi	ile Hyd	rograp	hic Sur	vey									
20	Procedural Order Adopted by Court	26.7 mo	12/1/2003	95%													95%	6 P	rocedu	ra Or	rder	Adopt	ed by C	ourt										
21	Adjudication of Subfiles	7.5 mo	6/30/2004	50%															50%	ά 🗛	djudi	cation	of Sub	files										
22	Inter Se Proceedings	6.4 mo	12/31/2004	0%																3			roceed											
23	Final or Partial Decree Order	3.15 mo	3/30/2005	0%																0%		Final	or Part	ial Dec	ree Or	der								
324	La Plata Phase II March 13, 1975	283 mo	9/30/2005	73%																		۱ 🛡	a Plata	Phase	II Mar	:h 13, 1	975							
325	Adjudication Filed in Federal or State Court	1.1 mo	1/31/1984	100%	Adjudicat	tion Fil	ed in Feder	al or S	State Cou	rt										munmunmu		•												
326	Perform & File Hydrographic Survey	21.1 mo	6/30/2004	75%														75	% Pe	rfc rm	& Fi	ile Hyd	rograp	hic Sur	vey									
27	Procedural Order Adopted by Court	34.15 mo	6/30/2004	95%													95%	6 P	rocedu	ra Or	rder	Adopt	ed by C	ourt										
328	Adjudication of Subfiles	6.4 mo	12/31/2004	50%																50%	Ad	judicat	ion of S	Subfiles	5									
329	Inter Se Proceedings	6.4 mo	6/30/2005	0%																				edings										
30	Final or Partial Decree Order	3.25 mo	9/30/2005	0%																				artial D		Order								
31	San Juan Phase I March 13, 1975	289.3 mo	3/30/2006	67%													_						San J	uan Pl	nase I	March 1	13, 1975	;						
32	Adjudication Filed in Federal or	1.1 mo	1/31/1984	100%	Adjudicat	tion Fil	ed in Feder	al or S	State Cou	rt										ann ann ann ann ann ann ann ann ann ann														
33	State Court Perform & File Hydrographic Survey	14.75 mo	12/31/2004	50%															50%	Pe	erforr	n & Fil	e Hydro	ographi	c Surv	ey								
34	Procedural Order Adopted by Court	40.55 mo	12/31/2004	95%													95%	6 P	rocedu	ra Or	rder	Adopt	ed by C	ourt										
35	Adjudication of Subfiles	6.4 mo	6/30/2005	25%																259	%	Adiudi	cation	of Subf	iles									
336	Inter Se Proceedings	6.35 mo	12/30/2005	0%																				oceedir										
337	Final or Partial Decree Order	3.2 mo	3/30/2006	0%																num num	09				-	ee Orde	₽r							
38	San Juan Phase II March 13, 1975	296.75 mo	10/30/2006	68%				_																1		1	ch 13, 19	975						
39	Adjudication Filed in Federal or	1.05 mo	1/30/1984	100%	Adjudicat	tion Fil	ed in Feder	al or S	State Cou	rt													•											
40	State Court Perform & File Hydrographic Survey	22.2 mo	7/30/2005	50%															50%	Pe	rforr	n & Fil	e Hydro	ographi	c Surv	ey								
41	Procedural Order Adopted by Court	48.05 mo	7/30/2005	95%													95%	6 P	rocedu	ra Or	rder	Adopt	ed by C	ourt										
42	Adjudication of Subfiles	6.45 mo	1/31/2006	25%																mannan	25%	a Adj	udicatio	on of S	ubfiles									
43	Inter Se Proceedings	6.35 mo	7/31/2006	0%																				Procee										
844	Final or Partial Decree Order	3.2 mo	10/30/2006	0%																		0%	Fina	al or Pa	rtial D	ecree O	rder							
45	Los Pinos - Navajo March 13, 1975	314.85 mo	3/30/2008	58%																			-	Ч Г	os Pin	os - Nav	vajo Ma	ırch 13,	, 1975					
846	Adjudication Filed in Federal or State Court	1.1 mo	1/31/1984	100%	Adjudicat	tion Fil	ed in Feder	al or S	State Cou	rt										minmin														
47	Perform & File Hydrographic Survey	34.95 mo	7/31/2006	25%															25%	Pe	rforr	n & Fil	e Hydro	ographi	c Surv	ey								
348	Procedural Order Adopted by Court	60.85 mo	7/31/2006	95%													95%	6 P				1	d by C											
349	Adjudication of Subfiles	6.3 mo	3/30/2007	0%																minimum		0%	a <mark>A</mark> dju	Idicatio	n of S	ubfiles								
350	Inter Se Proceedings	9.55 mo	12/31/2007	0%																- manual dialege			0% Ir	nter Se	Proce	dings								
351	Final or Partial Decree Order	3.15 mo	3/30/2008	0%																mmmm			0%	🔶 Fir	al or I	Partial D	Decree C	Order						
1					<u> </u>	<u> </u>	<u> </u>			1	<u> </u>	I		<u></u>		1			I				I	•	<u> </u>	I			<u>. </u>	<u> </u>	1	1	1	
Diect: A	djudicationrev			Milestone	•			Rolle	ed Up Tas	k				Rolled	l Up Pr	rogress	;				E>	ternal	Tasks				(Group E	By Surr	nmary	-			,
	9/2003 Progress			Summary				Rolle	ed Up Mile	etone	\land			Split							Dr	oiact S	ummar	,										

ID	Task Name	Duration	Finish	% Complete	'84	'85	'86	5 '8	7 '88	8 '89	90 '90	'91	'92	'93	3 '9	4 '9	95 '9	96	'97	'98	'99	00	01	'02 '0	3 '04	'05	'06	'07
352	Hammond Irrigation District March	350 mo	12/30/2010	2%																								
353	13, 1975 Adjudication Filed in Federal or State Court	1.05 mo	1/30/1984	100%	Adj	udica	ation	Filed	in Fed	eral o	or Stat	e Cou	rt												AVIIII AVIIII AVIIII AVIIII AVIIII AVIIII AVIIII AVIIII AVIIII AVIIII AVIIII AVIIII AVIIII AVIIII AVIIII AVIIII			
354	Perform & File Hydrographic Survey	25.45 mo	12/31/2007	0%																						0%	Per	form 8
355	Procedural Order Adopted by Court	5.3 mo	2/29/2008	0%	_																				mmmmmm			0%
356	Adjudication of Subfiles	23.4 mo	12/31/2009	0%	-																							0%
357	Inter Se Proceedings	6.35 mo	6/30/2010	0%	-																				n man			
358	Final or Partial Decree Order	6.4 mo	12/30/2010	0%	-																							
359	Animas Phase I March 13, 1975	362.8 mo	12/30/2011	2%																								
360	Adjudication Filed in Federal or	1.1 mo	1/31/1984	100%	Adj	udica	ation	Filed	in Fed	eral o	or Stat	e Cou	rt															
361	State Court Perform & File Hydrographic Survey	25.5 mo	12/30/2008	0%	[0%	Perf
362	Procedural Order Adopted by Court	5.25 mo	2/27/2009	0%	-																							
363	Adjudication of Subfiles	23.5 mo	12/31/2010	0%	-																							
			6/30/2011	0%																					Internet			
364	Inter Se Proceedings Final or Partial Decree Order	6.4 mo	6/30/2011	0%																					INTERNET			
365		6.35 mo																										
366 367	Animas Phase II March 13, 1975 Adjudication Filed in Federal or	375.55 mo 1.1 mo	12/31/2012 1/31/1984	2%					:																			
368	State Court Perform & File Hydrographic Survey	25.5 mo	12/30/2009	0%	• •	uaica	ation	Filed	in Fed	erai o	or Stat	e Cou	T															.
300		25.5 110	12/30/2009																									0%
369	Procedural Order Adopted by Court	5.2 mo	2/26/2010	0%																								L
370	Adjudication of Subfiles	23.55 mo	12/30/2011	0%																								
371	Inter Se Proceedings	6.45 mo	6/29/2012	0%																								
372	Final or Partial Decree Order	6.3 mo	12/31/2012	0%																								
373	Animas Phase III March 13, 1975	388.3 mo	12/31/2013	2%																								-
374	Adjudication Filed in Federal or State Court	1.1 mo	1/31/1984	100%	Adj	udica	ation	Filed	in Fed	eral o	or Stat	e Cou	rt															
375	Perform & File Hydrographic Survey	25.55 mo	12/31/2010	0%																					annanna.			
376	Procedural Order Adopted by Court	5.25 mo	2/28/2011	0%	_																							
377	Adjudication of Subfiles	23.4 mo	12/28/2012	0%																								
378	Inter Se Proceedings	6.4 mo	6/28/2013	0%	1																							
379	Final or Partial Decree Order	6.4 mo	12/31/2013	0%	1																							
380	Animas Phase IV March 13, 1975	401.05 mo	12/31/2014	2%	_																							
381	Adjudication Filed in Federal or State Court	1.1 mo	1/31/1984	100%	Adj	udica	ation	Filed	in Fed	leral o	or Stat	e Cou	rt															
382	Perform & File Hydrographic Survey	25.55 mo	12/30/2011	0%																								
383	Procedural Order Adopted by Court	5.25 mo	2/28/2012	0%	-																							
384	Adjudication of Subfiles	23.4 mo	12/31/2013	0%																								
385	Inter Se Proceedings	6.35 mo	6/30/2014	0%	-																							
386	Final or Partial Decree Order	6.4 mo	12/31/2014	0%																								
		, , , , , , , , , , , , , , , , , , ,												- i		<u> </u>		1	i					<u> </u>				
Project:	Adjudicationrev Task			Milestone		-	•			_		Jp Tas								dUpl	Progre	ess					nal Ta	
⊔ate: 12	2/9/2003 Progress			Summary								Jp Mile		\wedge					Split							D	of Cum	nmary



ID -	ask Name	Duration	Finish	% Complete	'84 '	85 '86	5 '87	'88	'89	'90 '	91 '9	92 '93	3 '94	4 '95	'96	'97	'98	'99	'00 '0	1 '02	2 '03	'04	'05	'06	'07 '0)8 '(09 '10	11	'12 '1	13 '	'14 '	'15 '1	6 '17	· '18	3 '19
387	Animas Phase V March 13, 1975	414.05 mo	12/31/2015	2%																		ļ —													se V Ma
388	Adjudication Filed in Federal or State Court	1.1 mo	1/31/1984	100%	Adjudi	cation	Filed in	n Feder	al or S	State Co	ourt																					Ť			
89	Perform & File Hydrographic Survey	25.5 mo	12/31/2012	0%																							0%	Per	orm & F	ile Hy	ydrogi	raphic	Survey	,	
890	Procedural Order Adopted by Court	5.3 mo	2/28/2013	0%																									0%) Pr	ocedi	ural O	order Ad	dopted	by Co	ourt
91	Adjudication of Subfiles	23.4 mo	12/31/2014	0%																		manna							0%	Adjud	dicatio	on of S	ubfiles		
92	Inter Se Proceedings	6.4 mo	6/30/2015	0%																										(0% Ĭ	Inter Se	e Proce	eding	js
93	Final or Partial Decree Order	6.6 mo	12/31/2015	0%																		manna									0%	🔶 Fin	al or P	artial I	Decree
394	Animas Phase VI March 13, 1975	427.1 mo	12/30/2016	2%																														nimas	s Phase
95	Adjudication Filed in Federal or State Court	1.1 mo	1/31/1984	100%	Adjudi	cation	Filed in	n Feder	al or S	State Co	ourt																						Ĭ		
396	Perform & File Hydrographic Survey	25.5 mo	12/31/2013	0%																								0%	Perfor	m & F	File Hy	ydrogra	aphic S	urvey	!
397	Procedural Order Adopted by Court	5.3 mo	2/28/2014	0%																									0%	% <mark>)</mark> Pr	rocedi	ural Or	der Ad	opted	by Co
898	Adjudication of Subfiles	23.65 mo	12/31/2015	0%																									1	0%	Adjud	dication	n of Su	bfiles	,
99	Inter Se Proceedings	6.45 mo	6/30/2016	0%																											(0% In	ter Se	Proce	edings
00	Final or Partial Decree Order	6.55 mo	12/30/2016	0%																		arran										0%	Fina	l or Pa	artial [

Project: Adjudicationrev	Task	Milestone	•	Rolled Up Task		Rolled Up Progress	External Task
Date: 12/9/2003	Progress	Summary	V	Rolled Up Milestone	$\Rightarrow \diamondsuit$	Split	 Project Summ
P:040078\FPE\SchedulesAdjudicationre	ev 120903.mpp				Page 13		

